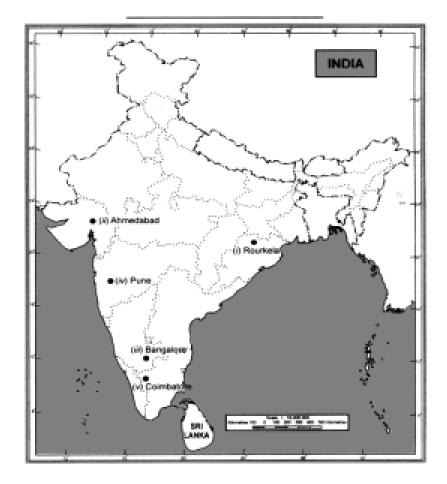
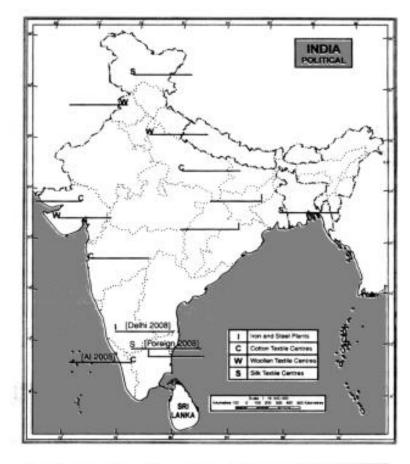
MANUFACTURING INDUSTRIES

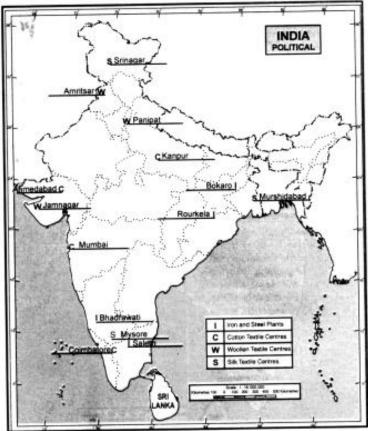
MAP/ PROJECT WORK

In the given outline map of India show the following appropriately.
(i) Rourkela (ii) Ahmedabad (iii) Bangalore (iv) Pune (v) Coimbatore.



2. On the given political outline map of India some industries are shown. Identify these features with the help of the map key and write their correct names on the line market against each in the map.





3. On the political outline map of India locate and label the following Software Technology Parks :

- (a) Pune
- (b) Guwahati
- (c) Vishakhapatnam
- (d) Chennai
- (e) Bhubaneshwar
- (f) Srinagar

[AI 2008] [Foreign 2008]

