
India

India is our country. India is known as the Land of unity in diversity as people from different religions, languages, cultures live united. India has 29 states and 7 union territories. New Delhi is the capital of India. India has several historical monuments. Taj Mahal is one such monument. It is situated in Agra on the banks of river Yamuna. Taj Mahal is built completely using white marble stones. This most beautiful monument is recognised as one of the seven wonders of the world.

Taj Mahal



Sanchi Stupa



GangaiKonda Cholapuram



St George Fort




•

Some other historic monuments in India include India Gate in Delhi, Sanchi Stuba near Bhopal, Gateway of India in Mumbai, St George Fort and GangaiKonda Cholapuram in Tamil Nadu.

Gateway of India



India Gate






Collect and paste pictures of seven wonders of the world.


Africa

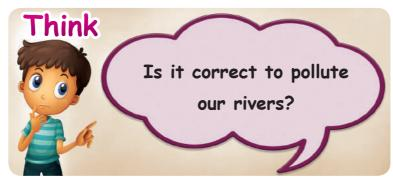
Africa is the second largest continent of the seven continents of the world, The world's longest river the Nile and the world's largest desert the Sahara, both are home in Africa. More than 50% of the world's gold and diamonds come from the mineral rich continent of Africa.

Sahara










Clean River

Polluted River









The continent was uninhabitable (Not fit for habitation) and remained unknown for thousands of years, earning it the name of 'Dark Continent'

Some countries in African continent are: Sudan, Libya, Egypt, Kenya, Zimbabwe, Ethiopia and Guinea.

North America

North America is entirely within the Northern Hemisphere.

North America is the third largest continent by area, following Asia and Africa. The largest fresh water lake, Lake Superior is located in this continent. The Mississippi - Missouri, is one of the longest river located in North America. The United States of America (USA) is a part of North America.







North America is the only continent in the world that has all climatic types.

Some countries in North American continent are: Canada, Mexico, Nicaragua, Honduras, Cuba, Guatemala, Panama and Costa Rica.


South America

South America is located mostly in the Southern Hemisphere, with a relatively small portion in the Northern Hemisphere. The world's largest river which is also the second longest is the Amazon river in South America. Brazil a country in South America is one of the largest coffee producer in the world. The Andes is one of the longest mountain range in South America. Andes is an example of fold mountain. Mt. Aconcagua is the highest peak in the Andes. One of the highest volcanoes of the world, Mt. Cotopaxi is found in this continent.



The Amazon rainforest covers most of the Amazon Basin in South America.







Some countries in South American continent are Argentina, Bolivia, Brazil, Colombia, Ecuador, Paraguay, Peru, Uruguay and Venezuela.



Write the name of the country and its continent in the table below.

Country	Continent

Antarctica

Antarctica is the coldest continent on Earth. It is also called the White Continent or the Frozen Continent. Antarctica experiences half a year of sun light and half a year of complete darkness. Penguins are found in Antractica. There are only permanent research stations from different countries can be found there.

Penguins in Antractica.



Europe

Europe and Asia are parts of the same major landmass. Europe is separated from Asia by the Ural mountains and the Caspian Sea. The world's smallest country, the Vatican City, is in Europe. The Volga is one of the longest rivers in Europe.



Finland, in Europe, is called the 'Land of Lakes' because melting ice sheets have created a lot of lakes here.

•

Some countries in European continent are: France, Spain, United Kingdom, Germany, Norway, Austria, Greece, Spain, Portugal and Italy.



Vatican City (Italy)



London (England)



LET US WINOW

Russia, the country stretches over a vast expanse of Eastern Europe and Northern Asia.



Ukraine's Steppe region is called the **Bread Basket of Europe** because it produces a large amount of wheat.

Think



Which state is called the **Bread Basket of India?**

Australia

Australia is an Island continent covered with unique landscapes and natural wonders. The Great Barrier Reef, the pride and joy of Australia is made up of nearly 2,500 individual reefs and visible from space. Australia includes the islands of Tasmania and numerous small islands.





Glossary

Civilisation : A society in an advanced state of social

development.

Island : A piece of land surrounded by water.

Monument : A building that is of historical importance

and preserved as public property.





Recap

- Earth has seven continents. Each of these seven continents is divided into countries.
- The names of the seven continents of the world are: Asia, Africa, North America, South America, Antarctica, Europe and Australia.





I. Choose the correct answer.

- 1. There are _____ continents in the world.
 - a) Five
- b) Seven
- c) Nine



- a) Africa
 - b) Asia
- c) North America
- 3. _____ is the longest river in the world.
 - a) Kaveri
- b) Ganga
- c) Nile
- 4. Lake Superior is located in _____
- a) North America b) Australia c) Europe
- 5. Penguins are found in _____
 - a) Asia
- b) Antarctica c) Africa

II. Match the following.

1	Asia	Vatican city
2	Africa	Amazon forest
3	Europe	Sahara desert
4	South America	Kangaroo
5	Australia	Biggest continent

III. True or False.

- 1. Asia is the third largest continent. ()
- 2. India has one of the seven wonders of the world. ()
- 3. Brazil is one of the largest coffee producer in the world. (
- 4. The great barrier reef is in India. ()
- 5. Antarctica has half year of light. ()




- 1. Name the continents.
- 2. Where is the Taj Mahal is located?
- 3. Describe North America's important features.
- 4. Where is the Great Barrier Reef located?
- 5. Which continent is called the Frozen continent?

V. Answer the following in detail.

- 1. Write a short note on any two continents.
- 2. Write a note on the monuments of India.
- 3. Give a detail study of Australia.





PROJECT:

Stick the flags of any five countries.



Class V - Mathematics, Science & Social Science (Term II, Volume 2) List of Authors and Reviewers

Academic Advisor

Dr. P. Kumar

Joint Director (Syllabus), SCERT, Chennai.

Academic Co-ordinator

Dr. K.S. Mozhiyarasi

Principal, DIET, Keelapalur, Ariyalur

Subject Co-ordinators Maths

D. Joshua Edison

Lecturer, DIET, Kaliyampoondi, Kanchipuram

Revathi. K

Lecturer, DIET, Perambalur.

Science

Dr. K. Chinthanaiyalan

B.T. Asst., GHS, Periyar nager, Nandambakkam, Kanchipuram.

Social Science

S. Maheswari

P.G. Asst., G.G.H.School, Villupuram.

Layout Design and Illustration Team

Yogesh, Yesu Rathinam, Adison Raj, Gopinath R Adaikkala Stephen S Santhiyavu Stephen, Poornachandran T.K. Yuvaraj, Prasanth C Pakkiri Samy

In-House QC

Rajesh Thangappan Jerald Wilson

Wrapper Design

Kathir Arumugam

Coordination

Ramesh Munisamy

Mathematics

Reviewers

Dr. Ramanujam

Professor, Institute of Mathematical Science, Tharamani, Chennai.

R. Krithika

Research Centre Azim Premji University, Bangalore

Authors

P.Kalpana

B.T. Assistant, PUMS, Alambakkam, Pullambadi Union, Tiruchirappalli.

S. Natarajan

B.T. Assistant, PUMS, Managethi, T. Palur Block, Ariyalur.

S. Muthamizh Selvan

Secondary Grade Teacher, PUPS, T. Palur, T. Palur Block, Ariyalur.

A. Elayaraja

Secondary Grade Teacher, PUMS, Koraikkuzhi, T. Palur Block, Ariyalur.

V. Kalaiyarasan

Secondary Grade Teacher, PUPS, Kavarapalayam, Andimadam Block, Ariyalur.

F. Vimal Raja

Secondary Grade Teacher, PUPS, Vengur Colony, Thirukoilur Block, Villupuram.

P. Malarvizhi

BT Asst., P.U.M.School, Padiyanallur Thiruvallur.

Science

Expert and Reviewer

Dr. K. Chinthanaiyalan

B.T. Asst., GHS, Periyar nager, Nandambakkam, Kanchipuram.

Authors

D. Radhakrishnan,

B.T. Asst., PUMS, Valambakkudi, Tanjavur.

P. Natarajan,

B.T. Asst., PUMS, Chinnapattakadu, Ariyalur.

Social Science

Reviewers

S. Gomathi Manickam,

B. T Asst, G.H.S.School, Old Perungalathur, Kanchipuram.

K. Velu

B.T Asst, G.G.H.S.School, Thalaivasal, Selam.

P. Balamurugan

P.G. Asst., G.B.H.S.School, Thammampatti, Salem Dist.

Srivathsan Ramasamy

Madhi Foundation, Chennai.

Authors

S. Maheswari

P.G. Asst., G.G.H.S.School, Villupuram.

R. Chitra

B.T. Assistant, Isha Vidhya Matric.H.S.S, Coimbatore.

Uma Maheswari

B.T. Assistant, Isha Vidhya Matric.H.S.S, Coimbatore.

QR - Code Management Team

R. Jaganathan,

SGT,PUMS, Ganesapuram, Polur, Tiruvannamalai.

S. Albert ValavanBabu,

B.T. Asst., G.H.S, PerumalKovil, Paramakudi, Ramanathapuram.

M. Murugesan

B.T.Asst., P.U.M.School, Pethavelankottagam, Muthupettai.

This book has been printed on 80 GSM Maplitho paper. Printed by offset at:



NOTES







NOTES



